

Virginia Ave NW Protected Bike Lanes Wednesday, April 21st, 2021 ANC 2A Monthly Meeting



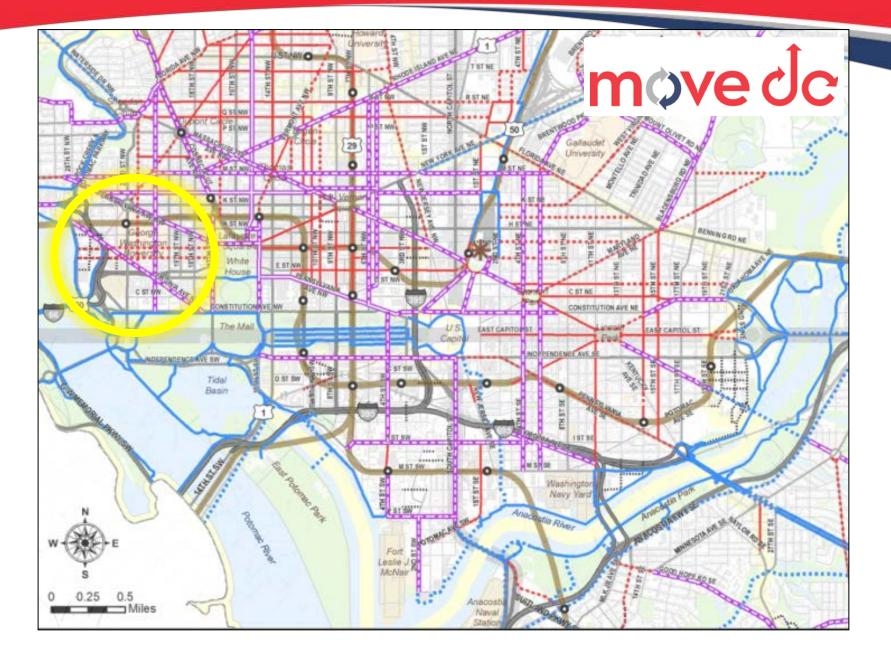
Agenda

- Project Context
- Project Background
- Public Comments
- Design Revisions



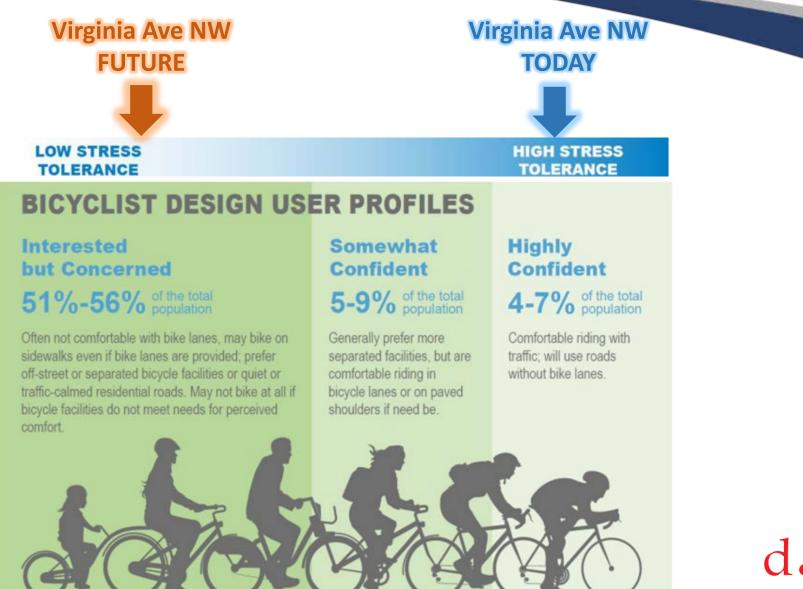
2

Part of a network





Why Protected Lanes?



OCMURIEL BOWSER, MAYOR

Project Timeline

March 2nd, 2020: West End Bike project public meeting

Fall 2020: DDOT outreach to Virginia Ave organizations

February 2nd, 2021: DDOT issues Notice of Intent

April 15th, 2021: Notice of Intent comment period closed

We are here –

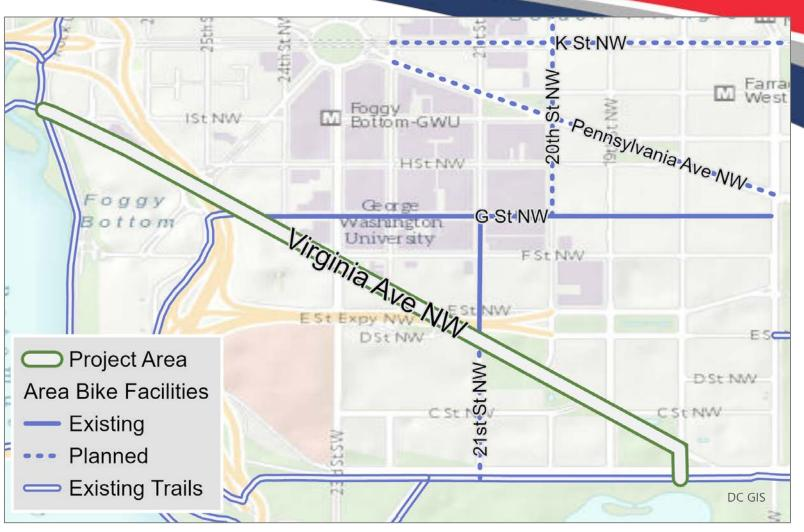
Spring 2021: DDOT to complete final design

Summer/Fall 2021: Construction

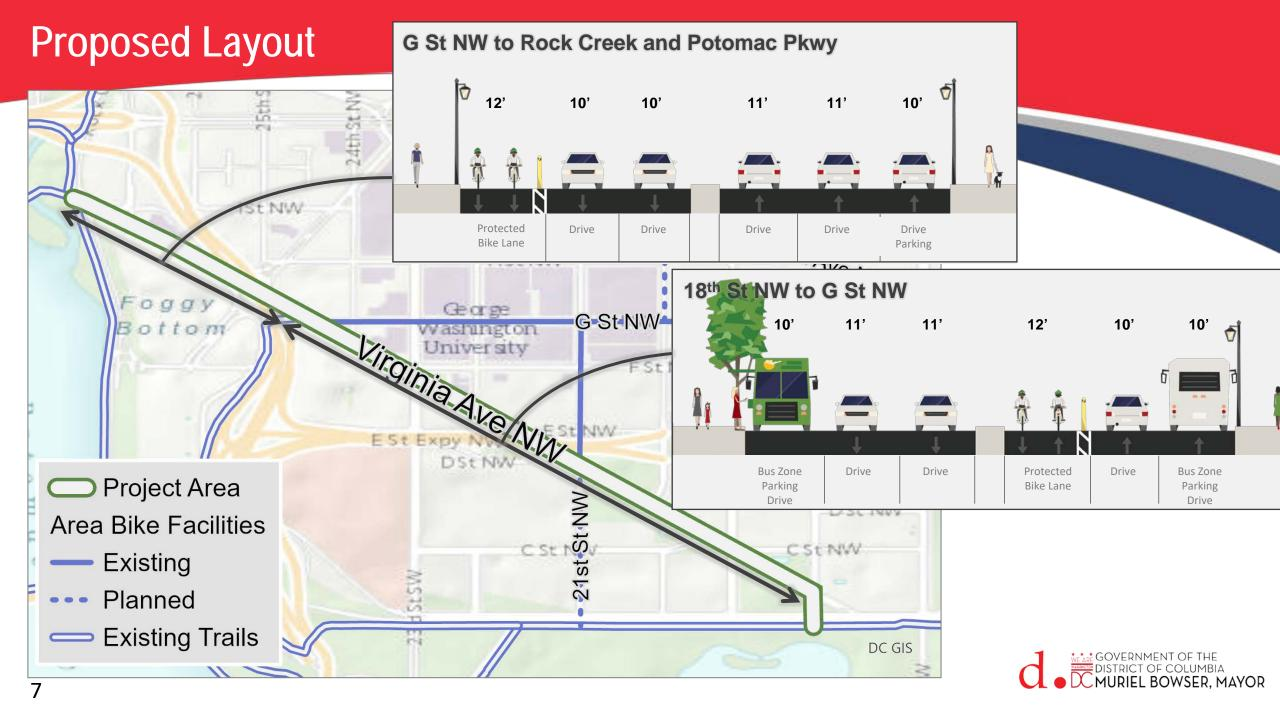


Project Background

- Identified as a useful route by previous plans and people already use it!
- Connects regional trail network, downtown, and National Mall
- Most parts of roadway have excess capacity

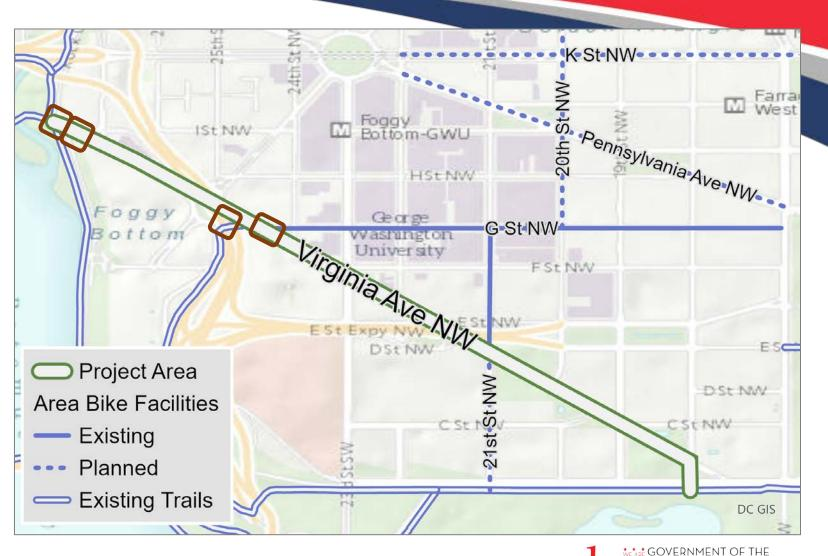






Changes to design

- Separated space for bicyclists and pedestrians at Rock Creek Parkway
- Left turn lane and signal at 27th St NW
- Protected Bike Lane Connection on New Hampshire Ave to I-66/ Theodore Roosevelt Bridge Trail
- Simplified connection with G St NW



DISTRICT OF COLUMBIA MURIEL BOWSER, MAYOR

8

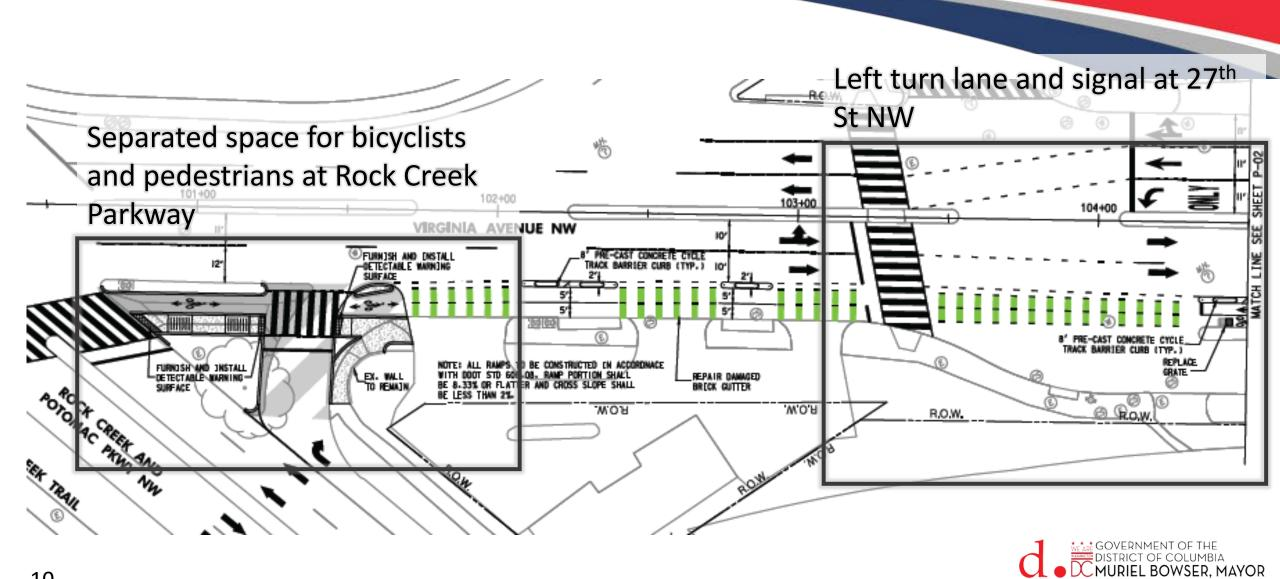
Changes to design

- Simplified connection with G St NW
- Protected Bike Lane Connection on New Hampshire Ave to I-66/ Theodore Roosevelt Bridge Trail





Changes to design





Public Support

• Received 24 public comments including

- 13 from residents
- 11 from organizations
- No comments outright oppose project, 7 recommended revisions due to concerns that fall into 3 categories:
 - Traffic delays Rock Creek and Potomac Pkwy and access to the Kennedy Center during events
 - Safety concerns Driveway conflicts at the Watergate and interactions between pedestrians and bicyclists
 - Streetscape Desire for larger plan to beautify Virginia Ave NW



Contact Information

Kevin Harrison Kevin.Harrison@dc.gov 202-848-8829

